Flock to the River Valley

North Alabama Birding Trail



Florence/Lauderdale Tourism

One Hightower Place

Phone: (256) 740-4141

Greater Jackson County

Chamber of Commerce

Scottsboro, AL 35768

Phone: (256) 259-5500 (800) 259-5508

Fax: (256) 259-4447

407 E. Willow Street, PO Box 973

www.jacksoncountychamber.com

Huntsville/Madison County

500 Church Street, Suite 1

Huntsville, AL 35801

Fax: (256) 551-2324 www.huntsville.org

Moulton, AL 35650

Fax: (256) 974-2400

& Visitors Bureau 200 Gunter Ave.

PO Box 711

(800) 582-6282

Fax: (256) 582-3682

Phone: (256) 974-1658

www.lawrencealabama.com

Marshall County Conventio

Guntersville, AL 35976

Phone: (256) 582-7015

www.marshallcountycvb.com

(800) space-4-U

of Commerce

Phone: (256) 551-2230

Lawrence County Chamber

12001 AL Hwy 157, PO Box 325

Convention & Visitors Bureau

Florence, AL 35630

Fax: (256) 740-4142

www.flo-tour.org

(888) 356-8687

For more information: (866) 238-4748. (866) 23VISIT, www.northalabamabirdingtrail.com

Look for corresponding letter \land on map for the nearest local tourist information center. For complimentary Visitor Guide with detailed birding and site information, contact the local tourist information center or ADCNR.








Cullman Area Chamber of Commerce 301 2nd Ave. SW, PO Box 1104 Phone: (256) 734-0454, (800) 313-5114 Fax: (256) 737-7443 www.visitcullman.org

Decatur/Morgan County Convention & Visitors Bureau 719 6th Ave. SF. PO Box 2349 Decatur, AL 35601 Phone: (256) 350-2028, (800) 524-6181 Fax: (256) 350-2054 www.decaturcvb.org

DeKalb County Tourist Association 1503 Glenn Blvd. SW, PO Box 681165 Fort Payne, AL 35968 Phone: (256) 845-3957, (888) 805-4740 Fax: (256) 845-3946 www.tourdekalb.com





origin or disability in its hiring or employment practices nor in admission to, access to, or operations of vices or activities. Funding for this project has been provided in part from the Tennessee Valley Authority, a federal agency. Information on the equal opportunity obligations imposed as a result of such funding may be ob-/www.tva.com/moreinfo/ndnotice.ndf.This document is available in alternative formats upon request













Flock to the River Valley

North Alabama Birding Trail




Visitor Map



For millions of years, the Tennessee River has cut its way through the Cumberland Plateau, carving the Tennessee Valley, one of the most diverse and beautiful landscapes in the south. Dense woodlands and rich waters originally attracted prehistoric peoples and started the long history of the area as a commercial and cultural crossroads. Civil War battles, engineering breakthroughs, and trading links throughout the Mississippi Basin have all contributed to a cultural richness which is complemented by a diversity of birds and other wildlife.


As the habitats vary through the valley, so do the seasons. Spring is heralded by the return of neotropical songbirds that utilize the forested hilltops as rest stops on their journey northward. Summer is filled with breeding woodland species such as flashy Pileated and Red-headed woodpeckers, boisterous Great-crested Flycatchers and Carolina Wrens, and skulking Kentucky and Swainson's warblers. In the fall months, migrant waterfowl, Sandhill Cranes, and a variety of raptors return to spend the winter in the valley or at least pass through on their way farther south. Once winter's chill is in the air, large roosts of Bald Eagles form and can be found with abundant waterfowl and gulls.

Birding opportunities in North Alabama compliment other outdoor recreational activities including hiking, boating, fishing, and caving.



Landscapes in the region range from **Tupelo Swamps to** blazing fields of wildflowers, and towering forests of oak and hickory to vast sheets of open water replete with loafing waterfowl.

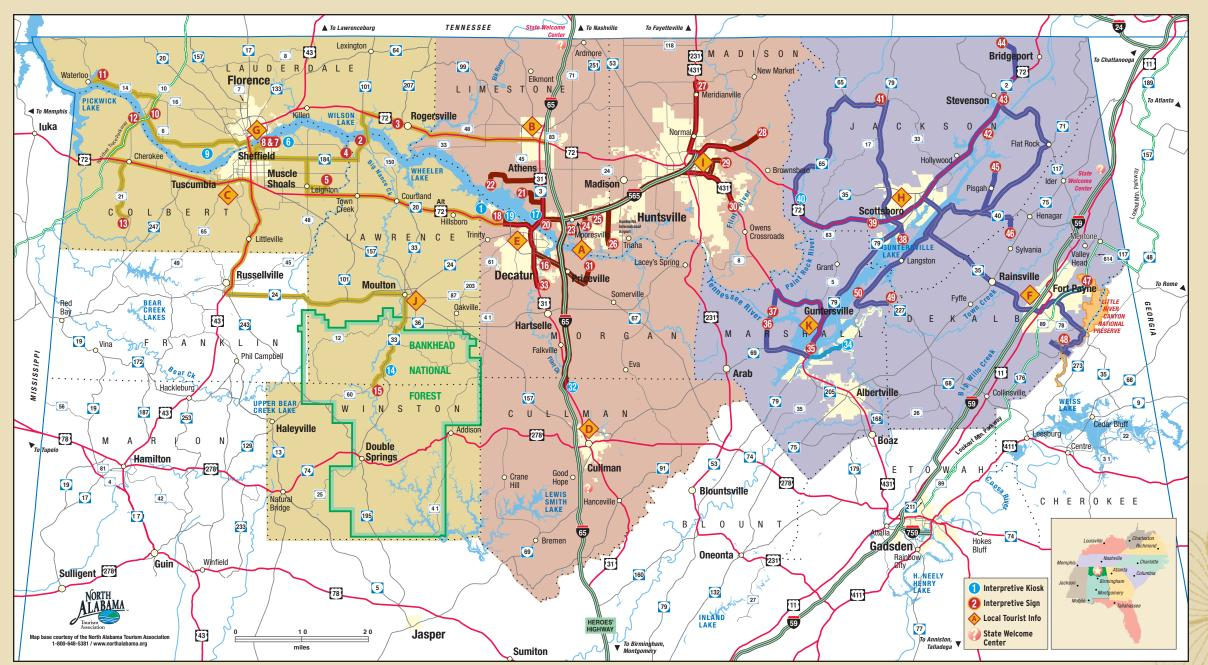




Guntersville State Park/Teaming with Wildlife




(Cover photo: Belted Kingfisher/Alan Murphy)











Northwest Loop

- 1. Mallard Fox Creek WMA
- 2. Wheeler Dam South Landing
- 3. Joe Wheeler State Park
- 4. Town Creek Marsh
- 5. Leighton Ponds
- 6. Wilson Dam Visitor Center
- 7. Wilson Dam Rockpile Recreation Area
- 8. TVA Reservation
- 9. Key Cave National Wildlife Refuge
- 10. Natchez Trace Parkway Rock Springs Nature Trail
- 11. Waterloo
- 12. Natchez Trace Parkway Colbert Ferry
- 13. Freedom Hills WMA Walking Trail
- 14. Bankhead National Forest Firetower
- 15. Bankhead National Forest Sipsey Picnic Area

Central Loop

- 16. Wheeler NWR Visitor Center
- 17. Decatur Hospitality Nature Park
- 18. BP-Amoco Environmental Trail
- 19. 3M Wildlife Area
- 20. Wheeler NWR White Springs Dike
- 21. Swan Creek WMA
- 22. Round Island Recreation Area
- 23. Wheeler NWR Arrowhead Landing
- 24. Beaverdam Peninsula Tower
- 25. Wheeler NWR Beaverdam Swamp Boardwalk
- 26. Wheeler NWR Blackwell Swamp
- 27. Winfred Thomas Agricultural Research Station
- 28. Madison County Public Lake
- 29. Monte Sano State Park
- 30. Hays Nature Preserve
- 31. Wheeler NWR Cave Springs
- 32. Hurricane Creek Park
- 33. Wheeler NWR Dancy Bottoms

Northeast Loop

- 34. Guntersville State Park, Town Creek & Drive
- 35. Guntersville Peninsula
- 36. Guntersville Dam South
- 37. Guntersville Dam North
- 38. Goose Pond Colony
- 39. North Sauty Creek WMA/Sauta Cave NWR
- 40. Roy B. Whitaker Paint Rock River Preserve
- 41. Skyline Wildlife Management Area
- 42. Mud Creek Wildlife Management Area
- 43. Stevenson Town Park
- 44. Russell Cave National Monument
- 45. Gorham's Bluff/Coon Gulf
- 46. DeKalb County Public Lake
- 47. DeSoto State Park Azalea Cascade Trail
- 48. Little River Canyon National Preserve Drive
- 49. Buck's Pocket State Park, Morgan's Cove and South Sauty Creek
- 50. Murphy Hill